

FOR SALE

6,328 SF available at High Country Business Park in Carrollton, Texas



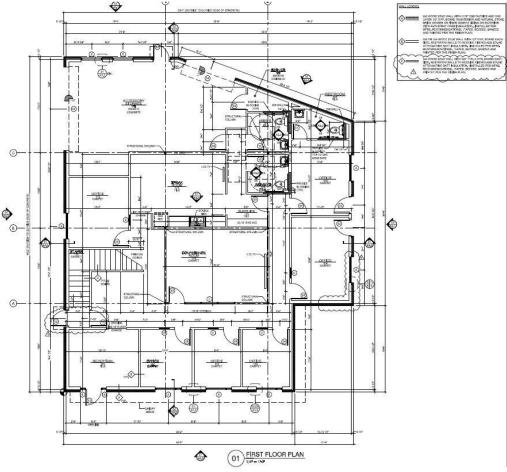
- Easy access to Dallas North Tollway and George Bush Turnpike
- Near Plano Presbyterian Hospital and Baylor Medical Center
- ☐ Located in a professionally managed Business Park
- ☐ Great for small to medium sized businesses
- Strong area demographics

View Listing

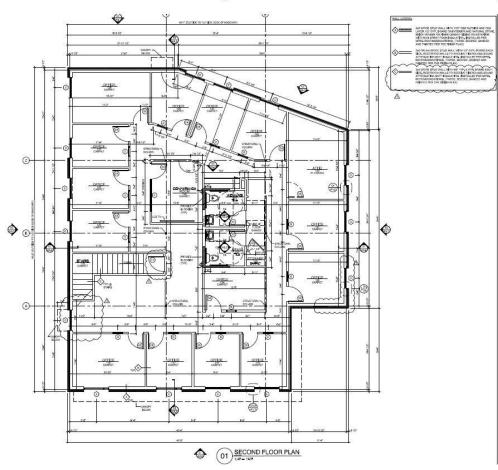


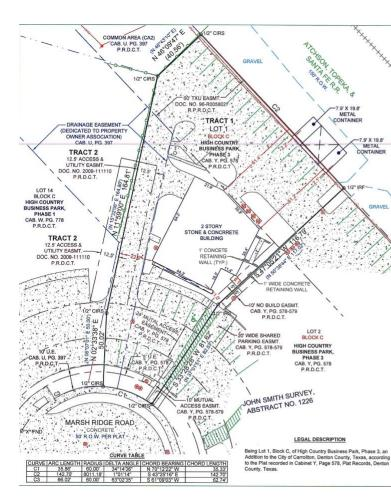
Craig Godfrey
(972) 733-3333
craig@granberryproperties.com

First Floor Plan



Second Floor Plan





SURVEYOR NOTES

- This survey is certified to Chicago Title Company, Landmark Bank, 4336 Marsh Ridge, LLC, and is only valid for G.F. No. 8000361801162.
- The bearings shown on this survey are based on GPS observations utilizing the Alterra RTK Net NAD 83 (2011) Datum.
- 3. Elevations shown on this survey are based on GPS observations utilizing the Alterra RTK Network NAVD(88) Datum, (Geoid 12A)
- This document represents an accurate on the ground survey of 4336 Marsh Ridge in the City of Carrollton, Denton County, Texas, on December 19th, 2018.

SCHEDULE B EXCEPTIONS OF COVERAGE

Subject to the easements as shown on Schedule "B" of the title commitment provided by Chicago Title Insurance Company with G.F. No. 8000361801162 as listed below:

(h.) Mutual Access and Utility Easement Agreement

Recording Date: September 16th, 2009
Recording No.: Clerk's File No. 2009-111110, Real Property Records, Denton County, Texas.
Affects as shown.

(L) Easements, building lines and other matters as shown or provided for on the Plat recorded in Cabinet W, Page 778, Plat Records, Denton County, Texas. Does not affect.

(j.) Easements and rights incidental hereto, as granted in a document:

Recording Date: October 31st, 1996 Recording No: Clerk's File No. 96-R0077833, Real Property Records, Denton County, Texas. Does not affect.

(k.) Any easements or rights of way for existing utilities or other rights of way over those portions of said land lying within the public right of way abandoned by resolution or ordinance No. 3-83.

Recording Date: July 15th, 1983 Recording No: Volume 1235, Page 994, Real Property Records, Denton County, Texas. Does affect. Not plottable.

(L) Any easements or rights of way for existing utilities or other rights of way over those portions of said land lying within the public right of way abandoned by resolution or ordinance No. 1-41.

Recording Date: June 24th, 1991 Recording No: Volume 3003, Page 995, Real Property Records, Denton County, Texas Does affect. Not plottable.

Recording Date: December 4th, 2006 Recording No.: Clerk's File No. 2006-146939, Real Property Records, Denton County, Texas. Does not affect.

(o.) Easements and rights incidental hereto, as granted in a document:

rding Date: August 21st, 1996

No. De (Roccather file No. 98-R0058027, Real Property Records, Denton County, Texas; as affects by the County of the County o

(p.) Entryway Sign and Retaining wall License and Perprtual Maintenence Acreement:

Recording Date: August 9th, 2006 Recording No.: Clark's File No. 2006-97802, Real Property Records, Denton County, Texas; Does not affect.

FLOOD NOTE

This property is located in "Non-shaded Zone X" as scaled from the F.E.M.A. Flood Insurance Rate Map dated April 18, 2011 and is located in Community Number 480167 as shown on Map Number 4816147105990. The location of the Flood Zone is approximate, no vertical datum was collected at the time of the survey. For the exact Flood Zone designation, please contact 1-(877) FEMA MAP.



I hereby certify that this survey, plan or report was prepared by me or under my direct supervision and that I am a licensed Land Surveyor







LEGEND

- LEGEND

 ALS BETER

 ARE CONTROL OF THE CONTROL OF TH



210 South Elm Street Suite: 104 Denton, TX 76201 (940) 222-3009 www.eaglesurveying.com TX Firm # 10194177

REVISION DATE DRAWN BY RZM/CF

